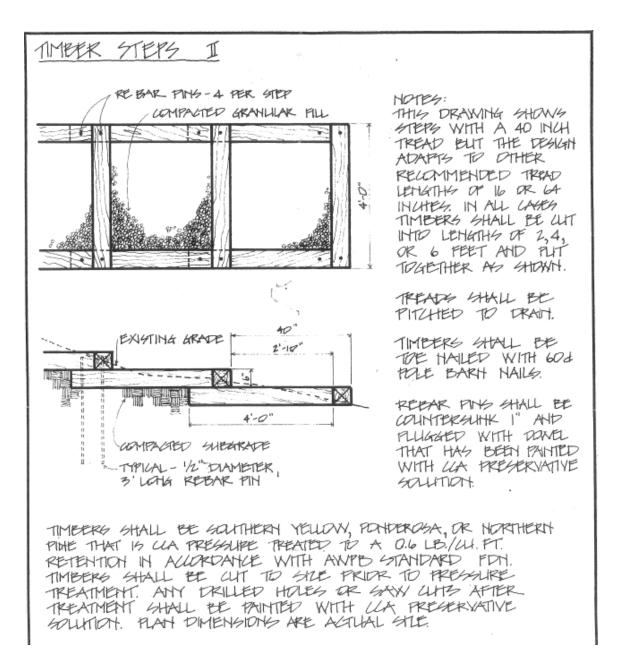
Erosion Control Steps

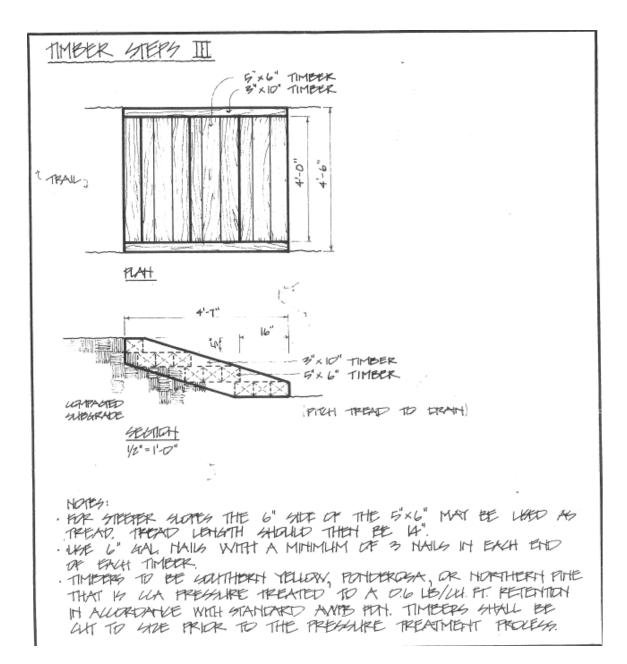
The erosion control steps were designed to control erosion down a steep muddy bank along the Lost Creek Hiking Trail. The steps still allow water to freely flow down them, but they stop the water from wearing down the steep slope more than it already has. Without these steps in place, this portion of the trail would continue to erode, and the slippery slope could pose a safety hazard for hikers.

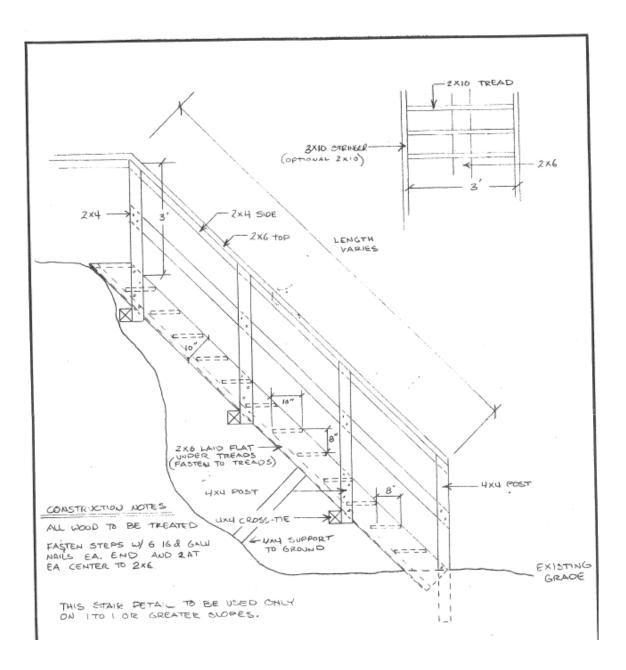


Before

After







MORE INFORMATION ON EROSION CONTROL STRUCTURES CAN BE FOUND BELOW

http://www.mda.state.mn.us/protecting/conservation/practices/wscob.aspx

http://www.nrcs.usda.gov/Internet/FSE_DOCUMENTS/nrcs143_026238.pdf

http://www.mn.nrcs.usda.gov/technical/eng/Consevation_Fact_Sheets/FS410_grade_stabiliza tion_structure.pdf